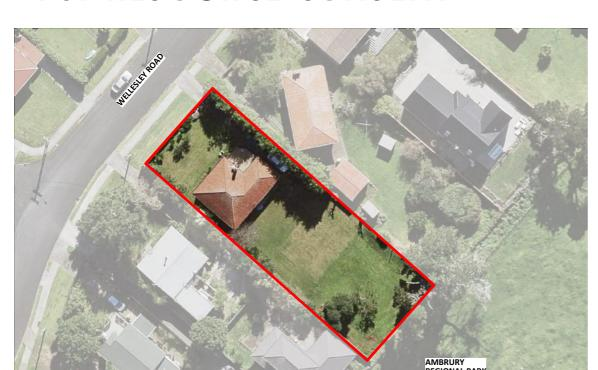
Calvin Yates

For RESOURCE CONSENT



Wellesley Road SITE ADDRESS

42 Wellesley Road, Mangare Bridge Auckland

LEGAL DESCRIPTION

Lot # Lot 20
D.P. # DP 45706
C.T. # NA52B/193
Area 1014m²

SITE ZONING

Exposure Zone D
Wind Zone High
Earthquake Zone 1

TOWN PLANNING

T.A. Auckland Council


AUP Residential - Mixed Housing Suburban Zone

Cato Bolam

PLANNERS | SURVEYORS | ENGINEERS ARCHITECTS | ENVIRONMENTAL

creating great places

RC Resour	ce Consent	
RC0	01 - WIP	Cover
RC1 Site		
RC101	01 - WIP	Existing & Demo Plan
RC102	01 - WIP	Proposed Site Plan
RC20 Over	all Plans	
RC201	01 - WIP	Ground Floor Plan (Lot1-4)
RC202	01 - WIP	First Floor Plan (Lot1-4)
RC203	01 - WIP	Roof Plan (Lot1-4)
RC204	01 - WIP	Ground Floor Plan (Lot5-7)
RC205	01 - WIP	First Floor Plan (Lot5-7)
RC206	01 - WIP	Roof Plan (Lot5-7)
RC21 Unit		
RC211	01 - WIP	Unit Type A (Lots 1,4)
RC212	01 - WIP	Unit Type B (Lots 2,3)
RC213	01 - WIP	Unit Type C (Lots 5-7)
RC3 Elevat	ions	
RC301	01 - WIP	North West Elevations
RC302	01 - WIP	North East Elevation
RC303	01 - WIP	South East Elevation
RC304	01 - WIP	South West Elevation

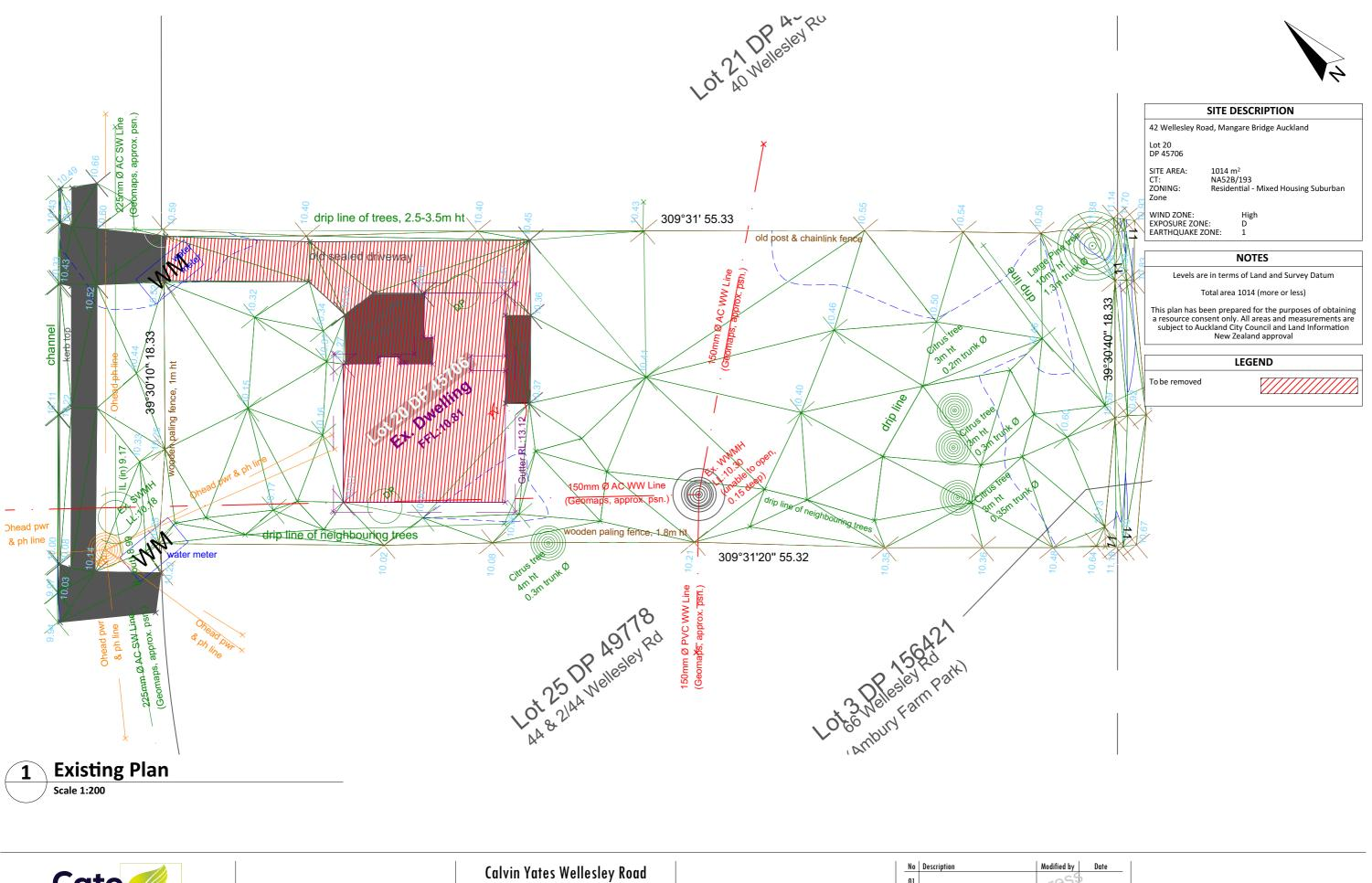


11/2021

ORIGINAL SIZE

DRAWING NO.

45789-DR-RCO





42 Wellesley Road, Mangare Bridge **Auckland**

This drawing and design remains the property of, and may not be reproduced or amended without the written permission of Cato Bolam Consultants Ltd. No liability shall be accepted for unauthorised use of this drawing and design.

Existing & Demo Plan

No	Description	Modified by	Date
01 - WI P	Concept Design Pro	gress	Work in Progress

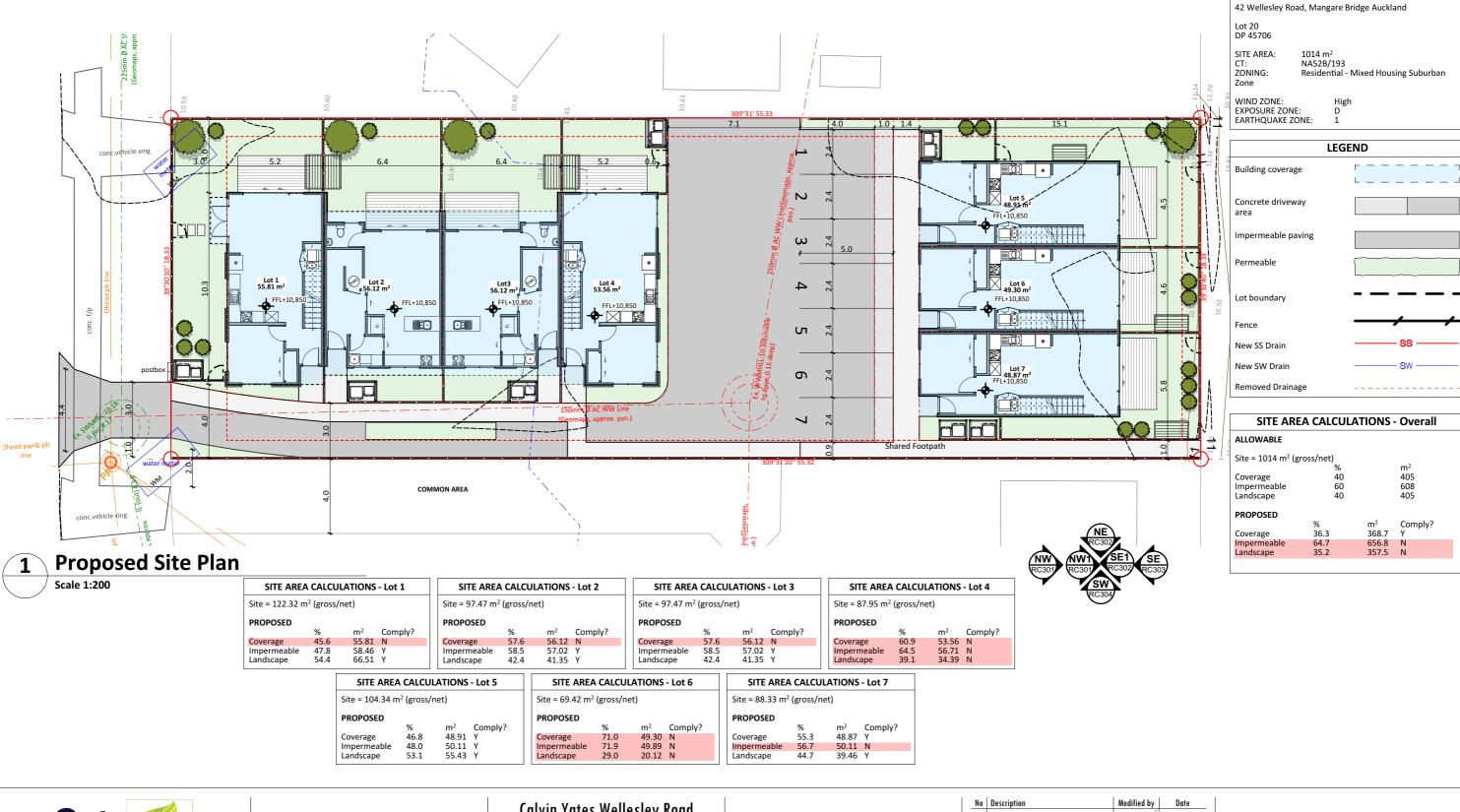
DAT	E	ORIGINAL SCALE	ORIGII	NAL SIZE
	12/11/2021	1:200		A3
DRA	WING NO.			REVISION

RESOURCE CONSENT

45789-DR-RC101 | 01 - WIP



SITE DESCRIPTION





This drawing and design remains the property of, and may not be reproduced or amended without the written permission of Cato Bolam Consultants Ltd. No liability shall be accepted for unauthorised use of this drawing and design.

Calvin Yates Wellesley Road

42 Wellesley Road, Mangare Bridge **Auckland**

Proposed Site Plan

No	Description	Modified by	Date
01 - WI P	Concept Design WORK in Pro	igres ^s	Work in Progress
	RESOURCE CO	NSENT	

DATE ORIGINAL SCALE ORIGINAL SIZE 12/11/2021 A3 DRAWING NO. REVISION 45789-DR-RC102 | 01 - WIP





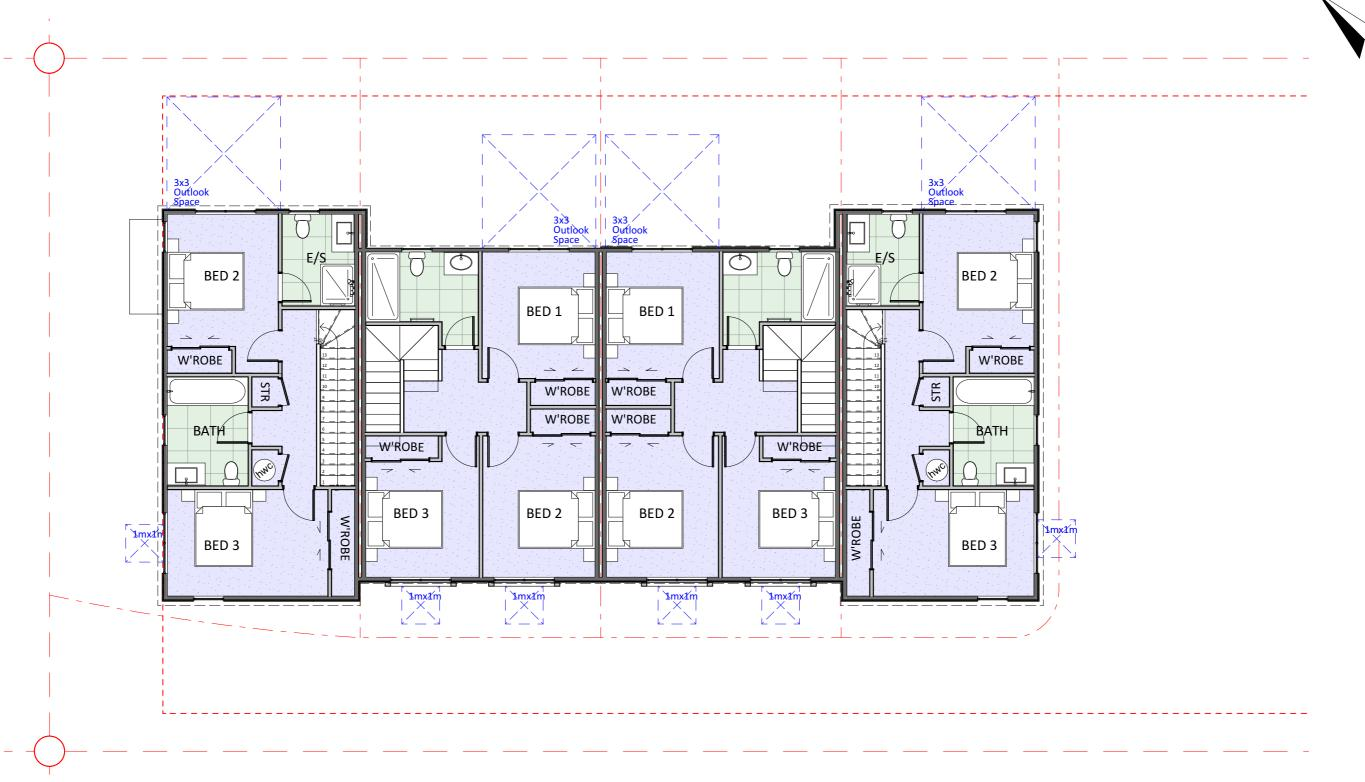
42 Wellesley Road, Mangare Bridge Auckland

This drawing and design remains the property of, and may not be reproduced or amended without the written permission of Cato Bolam Consultants Ltd. No liability shall be accepted for unauthorised use of this drawing and design.

Ground Floor Plan (Lot1-4)

No	Description	Modified by	Date
01 - WI P	Concept Design Nork in Pro	gress	Work in Progress
	RESOURCE COI	NSENT	

ORIGINAL SCALE	UKIUII	NAL SIZE
1:100		A3
1		REVISION
		1:100 5789-DR-RC201







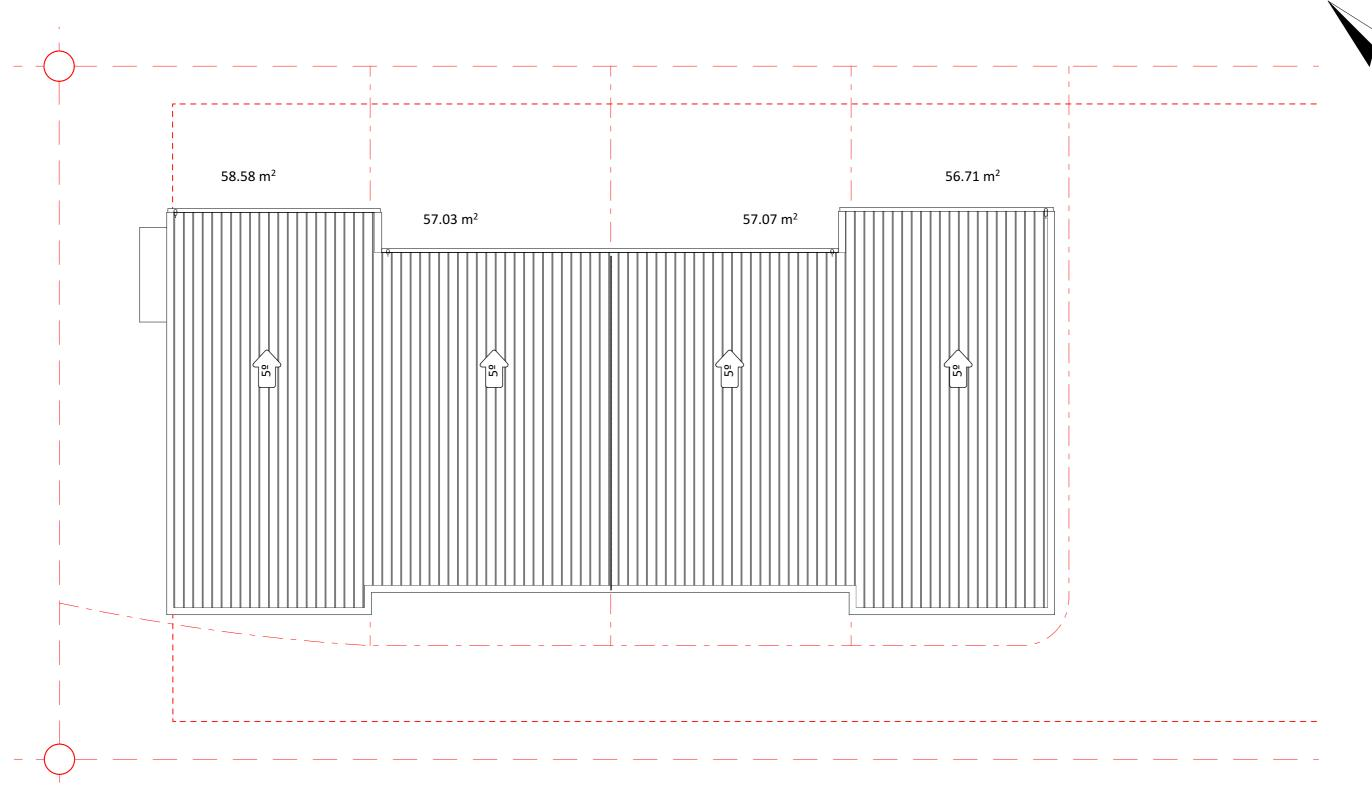
42 Wellesley Road, Mangare Bridge Auckland

This drawing and design remains the property of, and may not be reproduced or amended without the written permission of Cato Bolam Consultants Ltd. No liability shall be accepted for unauthorised use of this drawing and design.

First Floor Plan (Lot1-4)

No	Description	Modified by	Date
01 - WI P	Concept Design Work in Pro	gress	Work in Progress
	RESOURCE COI	NSENT	

DATE	ORIGINAL SCALE	ORIGII	NAL SIZE
12/11/2021	1:100		A3
DRAWING NO.			REVISION
4	5789-DR-RC2	02	01 - WI







42 Wellesley Road, Mangare Bridge Auckland

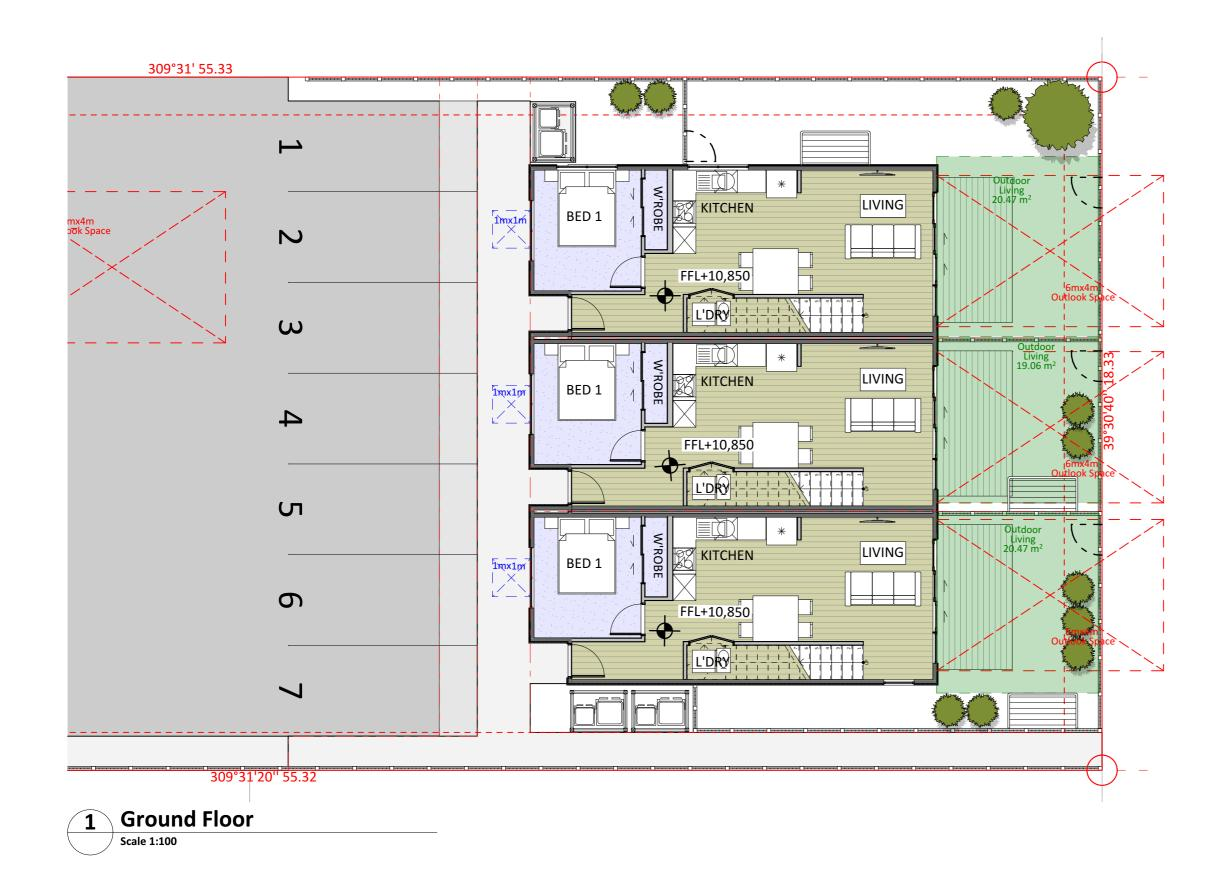
This drawing and design remains the property of, and may not be reproduced or amended without the written permission of Cato Bolam Consultants Ltd. No liability shall be accepted for unauthorised use of this drawing and design.

Roof Plan (Lot1-4)

No	Description	Modified by	Date
01 - WI P	Concept Design Work in Pro	gress	Work in Progress
	RESOURCE COI	NSENT	

DATE	ORIGINAL SCALE	ORIGII	NAL SIZE
12/11/2021	1:100		A3
DRAWING NO.			REVISION
	5789-DR-RC2	በ3	REVISION 01 -







This drawing and design remains the property of, and may not be reproduced or amended without the written permission of Cato Bolam Consultants Ltd. No liability shall be accepted for unauthorised use of this drawing and design.

Calvin Yates Wellesley Road

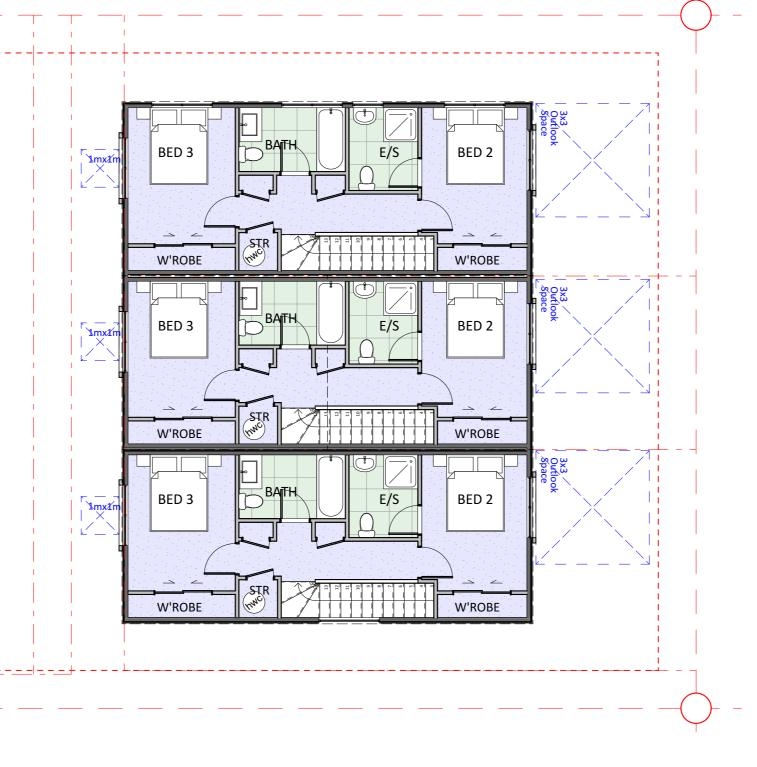
42 Wellesley Road, Mangare Bridge Auckland

Ground Floor Plan (Lot5-7)

No	Description	Modified by	Date
01 - WI P	Concept Design Work in Pro	gress	Work in Progress
	RESOURCE COI	NSENT	

DATE	ORIGINAL SCALE	ORIGI	NAL SIZE
12/11/2021	1:100		A3
DRAWING NO.	1		REVISION
4	5789-DR-RC2	04	01 - WI







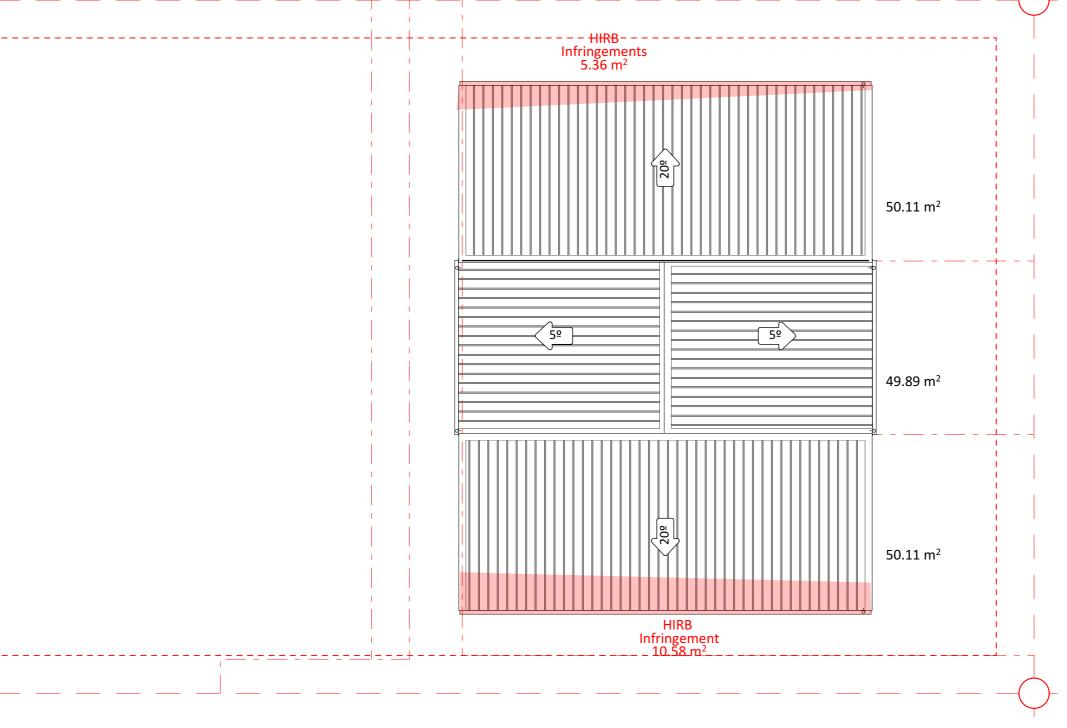


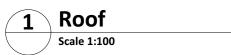
42 Wellesley Road, Mangare Bridge Auckland First Floor Plan (Lot5-7)

No	Description	Modified by	Date
01 - WI P	Concept Design Nork in Pro	gress	Work in Progress
	RESOURCE COI	NSENT	

ORIGINAL SCALE	ORIGII	NAL SIZE
1:100		A3
		REVISION
	1:100	







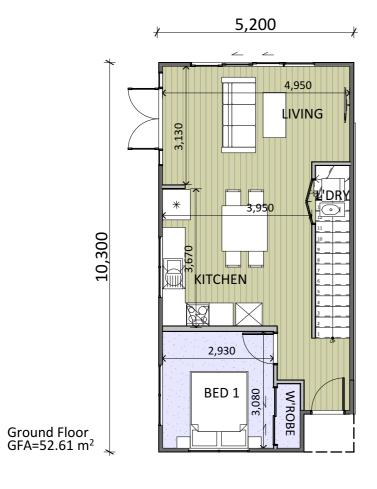


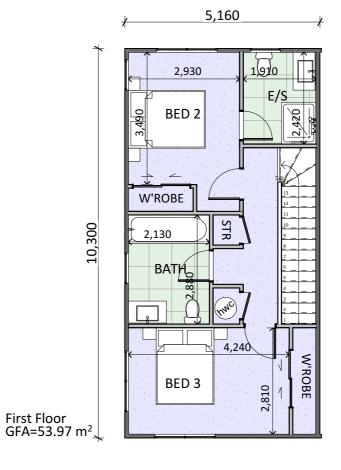
42 Wellesley Road, Mangare Bridge Auckland

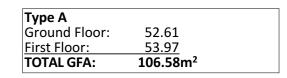
Roof Plan (Lot5-7)

No	Description	Modified by	Date
01 - WI P	Concept Design WORK in Pro	igres ⁸	Work in Progress
	RESOURCE COI	NSENT	

	10000000	05.0.			
DATE	ORIGINAL SCALE	ORIGII	NAL SIZE		
12/11/2021	1:100		A3		
DRAWING NO. REVISION					
4	5789-DR-RC2	06	01 - WIF		




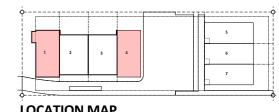






This drawing and design remains the property of, and may not be reproduced or amended without the written permission of Cato Bolam Consultants Ltd. No liability shall be accepted for unauthorised use of this drawing and design.





LOCATION MAP

All side units to have windows on outer walls Refer to **Overall Plans RC201, RC202**



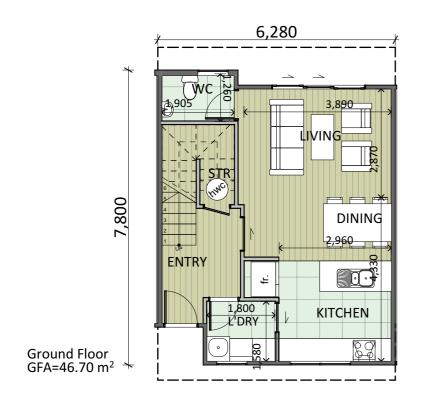
Calvin Yates Wellesley Road

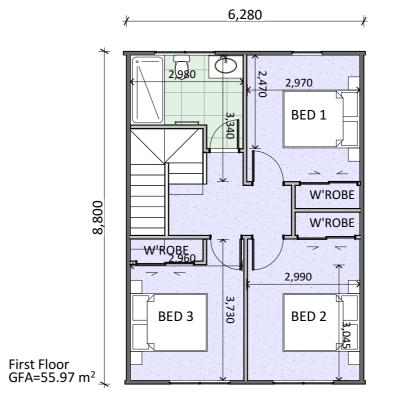
42 Wellesley Road, Mangare Bridge Auckland

Unit Type A (Lots 1,4)

No	Description	Modified by	Date
01 - WI P	Concept Design Work in Pros	ress	Work in Progress
	RESOURCE CO	NSFNT	

DATE	ORIGINAL SCALE	ORIGI	NAL SIZE
12/11/2021	1:100		A3
DRAWING NO.			REVISION
4	5789-DR-RC2	11	01 - WI





Type B Ground Floor: First Floor: TOTAL GFA: 46.70 55.97 **102.67m**²



This drawing and design remains the property of, and may not be reproduced or amended without the written permission of Cato Bolam Consultants Ltd. No liability shall be accepted for unauthorised use of this drawing and design.





LOCATION MAP

All side units to have windows on outer walls Refer to Overall Plans RC201, RC202



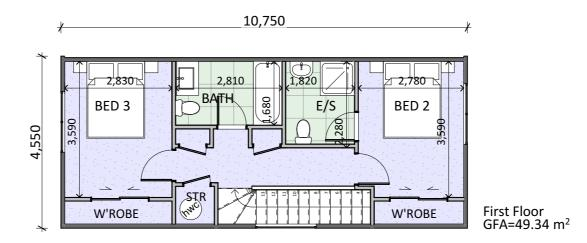
Calvin Yates Wellesley Road

42 Wellesley Road, Mangare Bridge Auckland

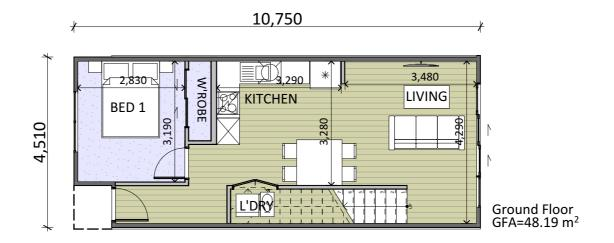
Unit Type B (Lots 2,3)

01		- 05	
WI P	Concept Design Work in Prog	liez.	Work in Progress

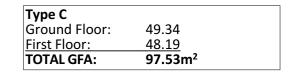
DATE	ORIGINAL SCALE	ORIGII	NAL SIZE
12/11/2021	1:100		A3
DRAWING NO.			REVISION
4	5789-DR-RC2	12	01 - WI

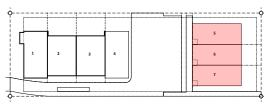












LOCATION MAP

NOTE*:

All side units to have windows on outer walls Refer to **Overall Plans RC204, RC205**



Calvin Yates Wellesley Road

42 Wellesley Road, Mangare Bridge Auckland

Unit Type C (Lots 5-7)

01		-055	
wı	Concept Design Work in Prog	162	Work in
W I	Mork		Progress

RESOURCE CONSENT

1:100		A3
	-	REVISION
		1:100 5789-DR-RC213

H16,000
3 Roof
2 First Floor

1 Ground Floor

MATERIAL KEY

A Timber Shiplap Cladding

B Masonry Brick Veneer Cladding

C Profiled Metal Roof

D Aluminium Joinery

1 North West Elevation (Lot 1)

RC102 Scale 1:100



North West Elevation (Lots 5-7)

RC102 | Scale 1:100



Calvin Yates Wellesley Road

42 Wellesley Road, Mangare Bridge Auckland

This drawing and design remains the property of, and may not be reproduced or amended without the written permission of Cato Bolam Consultants Ltd. No liability shall be accepted for unauthorised use of this drawing and design.

North West Elevations

No	Description	Modified by	Date
01 - WI P	Concept Design Work in Prog	yress	Work in Progress
	RESOURCE COI	NSENT	

ORIGINAL SCALE	ORIGII	NAL SIZE
1:100		A3
-		REVISION
	1:100	





1 North East Elevation 1 (Lot 5)

RC102 / Scale 1:100 Max Height 8m Lot 4 Lot 3 Lot 2 Lot 1 +16,000 3 Roof Α overhang yard infringement 0.09 m² +13,600 2 First Floor **MATERIAL KEY** Shiplap Cladding В Masonry Brick Veneer Cladding **Profiled Metal Roof** 1 Ground Floor **Aluminium Joinery**

North East Elevation 2 (Lots 1-4)

RC102 Scale 1:100



This drawing and design remains the property of, and may not be reproduced or amended without the written permission of Cato Bolam Consultants Ltd. No liability shall be accepted for unauthorised use of this drawing and design.

Calvin Yates Wellesley Road

42 Wellesley Road, Mangare Bridge Auckland

North East Elevation

No	Description	Modified by	Date
)1 - VI P	Concept Design Work in Pros	yress	Work in Progress
	RESOURCE COI	NSENT	

DATE	ORIGINAL SCALE	ORIGII	NAL SIZE
12/11/2021	1:100, 1:400		A3
DRAWING NO.			REVISION



MATERIAL KEY

Timber Shiplap Cladding

Masonry Brick Veneer Cladding

C Profiled Metal Roof

D

Aluminium Joinery

South East Elevation (Lot 5-7)

RC102 Scale 1:100

+13,600
2 First Floor

+10,850
1 Ground Floor

2 South East Elevation (Lot 4)
RC102 Scale 1:100



This drawing and design remains the property of, and may not be reproduced or amended without the written permission of Cato Bolam Consultants Ltd. No liability shall be accepted for unauthorised use of this drawing and design.

Calvin Yates Wellesley Road

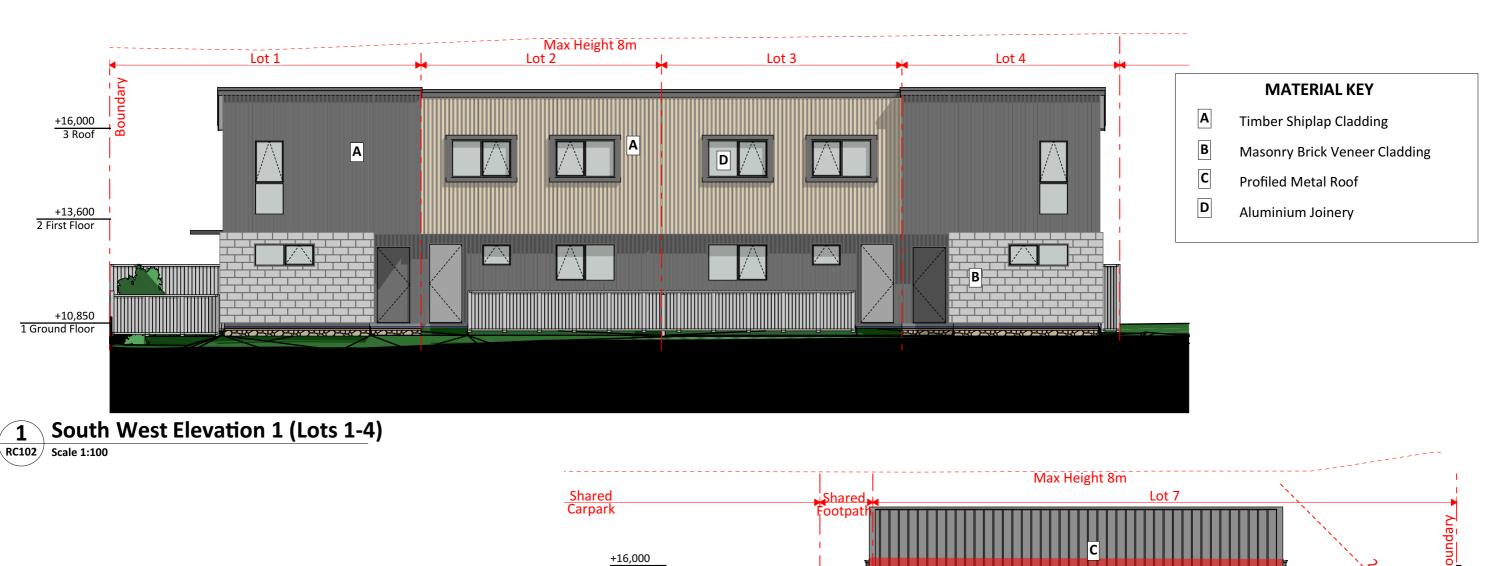
42 Wellesley Road, Mangare Bridge Auckland

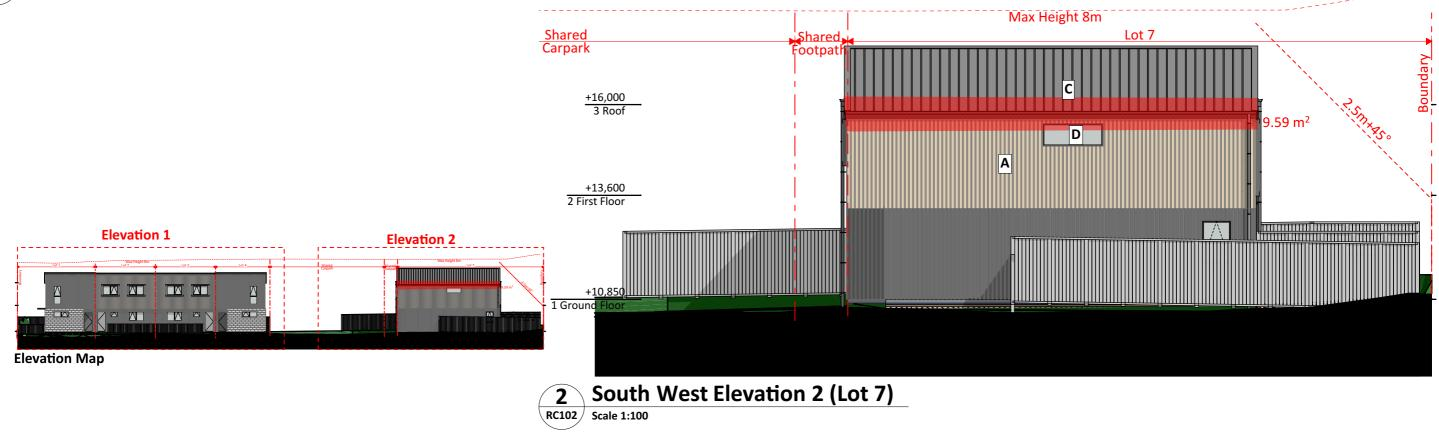
South East Elevation

01		-65	
-	Concept Design Work in Prog	res	Work in
WI	Concept Design		Progress
P	Morri		

RESOURCE CONSENT

1				
DATE	ORIGINAL SCALE	ORIGII	RIGINAL SIZE	
12/11/2021	1:100		A3	
DRAWING NO.	5789-DR-RC3		REVISION	
4	01 - WI			







This drawing and design remains the property of, and may not be reproduced or amended without the written permission of Cato Bolam Consultants Ltd. No liability shall be accepted for unauthorised use of this drawing and design.

Calvin Yates Wellesley Road

42 Wellesley Road, Mangare Bridge Auckland

South West Elevation

No 01	Description	Modified by	Date
WI P	Concept Design Work in Prog	ress	Work in Progress
	RESOURCE COI	NSFNT	

ORIGINAL SCALE	ORIGINAL SIZE	
1:100		A3
•		REVISION
	1:100	